

Hungarian Geographical Contest

Multimedia Test

- You have 25 questions to answer and 30 minutes time.
- There is always only ONE correct answer.
- Mark your choice on the answer sheet.
- You are not allowed to use any external help, including internet connection. Do not close the test window, do not switch to any other window on the computer.

Q.1.: Which country are these pictures related to?

- A) Sierra Leone
- B) Republic of South Africa
- C) Liberia
- D) Egypt







Q.2.: What is the name of the phenomenon?

- A) flash flood
- B) lahar
- C) mafic lava eruption
- D) nuée ardante



Q.3.: When this image was taken for the inhabitants of Kolkata it was a(n):

- A) autumn afternoon
- B) summer morning
- C) winter morning
- D) spring afternoon



Q.4.: All four pictures are related to one religious group. Which one is this?

- A) Yazidism
- B) Hinduism
- C) Sikhism
- D) Coptic orthodox Christianity









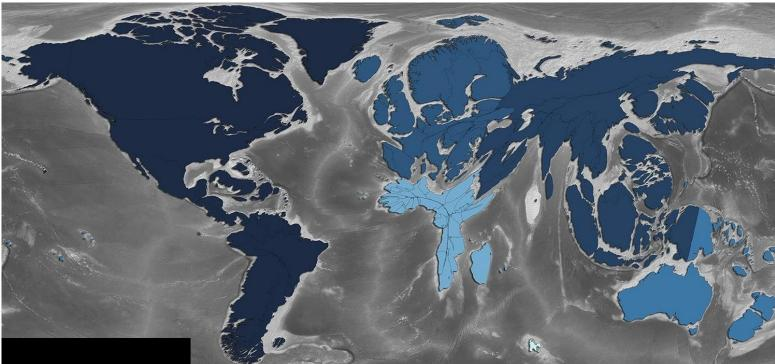
Q.5.: What phenomenon can be detected in this picture?

- A) an anticyclone on the northern hemisphere
- B) an anticyclone on the southern hemisphere
- C) a cyclone on the southern hemisphere
- D) a cyclone on the northern hemisphere



Q.6.: The countries of the world have been resized. According to which factor have they been transformed?

- A) average elevation
- B) total area of forests
- C) total length of their coastline
- D) population number of aboriginals



Q.7.: In this satellite image a/an [...] can be seen. (45° 57′ 54″ N, 63° 18′ 18″ E)

- A) desalination plant
- B) Cosmodrome
- C) cotton fields
- D) geothermal power plant



Q.8.: This animation represents the distribution, pattern and/or movement of:

- A) ocean garbage patch
- B) phytoplankton
- C) marinal nuclear explosions
- D) leaking oil tankers



Q.9.: The geomorphological feature in this picture is the result of the process of:

A) weatheringB) deflationC) abrasionD) leaching



Q.10.: This maps represents:

A) light pollution density

C) stock exchange connections

B) Chinese capital investments

D) internet connection density



Q.11.: The process caused by Scrat is called:

A) orogenyB) global warmingC) riftingD) continental drift



Q.12.: The vivid red colour of the water is the result of:

- A) algal bloom
- B) waste of slaughterhouses
- C) heavy metals originating from mines
- D) discharge of urban wastewater

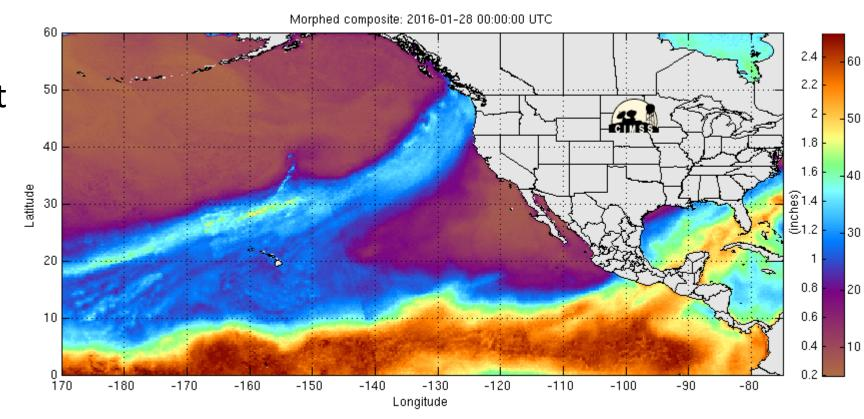






Q.13.: The so called Pineapple Express results in heavy rainfalls and snow on the west coasts of the US and Canada. But what is exactly Pineapple Express?

A) ocean currentB) convection currentC) atmospheric riverD) hurricane



Q.14.: The changes in this historical maps are the results of which process? A) gentrification

B) urban sprawl

- C) counterurbanisation
- D) immigration



Q.15.: In the region seen in the picture lives a large ethnic group in a mostly contiguous area spanning across four countries. Which are these countries?

A) Turkey, Iraq, Syria, Jordan
B) Turkey, Iraq, Iran, Syria
C) Turkey, Iraq, Iran, Armenia
D) Turkey, Iraq, Syria, Armenia



Q.16.: The geomorphological feature shown by the red arrow was formed by a/an:

- A) river
- B) glacier
- C) high tide at sea
- D) ice sheet




Q.17.: Film industry is a rapidly growing branch of services. Which of the following pictures was NOT an inspiration for an/a entertainment/movie maker company logo?

A) Picture A – Dreamworks

B) Picture B – Paramount Pictures

C) Picture C – Castle Rock

D) Picture D – Warner Brothers



Q.18.: The inhabitants of this village are living in an island country . Which one is this country and on which island are they living?

- A) Indonesia Sulawesi
- B) Philippines Mindanao
- C) Papua New Guinea New Guinea
- D) Malaysia Borneo



Q.19.: In the movie *"The English patient"* László Almásy and his group found a cave in the Sahara with interesting cave paintings. These paintings prove that:


A) The gravity on Earth was much smaller, people were floating in the air

B) There were more survivors after the Genesis flood

C) People were living in tribes, they hunted together and could already swim across the Nile

D) The climate was cooler in the Sahara, even with open water surfaces and the region was inhabited with ancient tribes

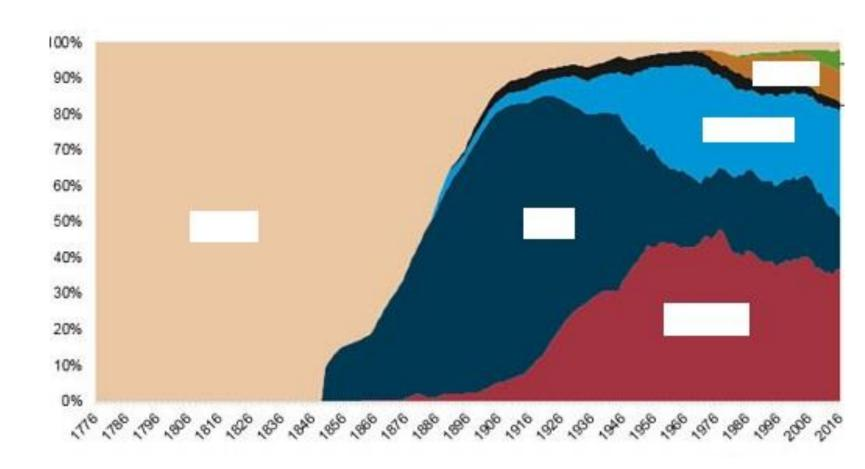




Q.20.: The diagram shows the energy consumption in the USA. Which energy source is represented by light blue?

A) petroleumB) natural gasC) hydroelectric

D) nuclear



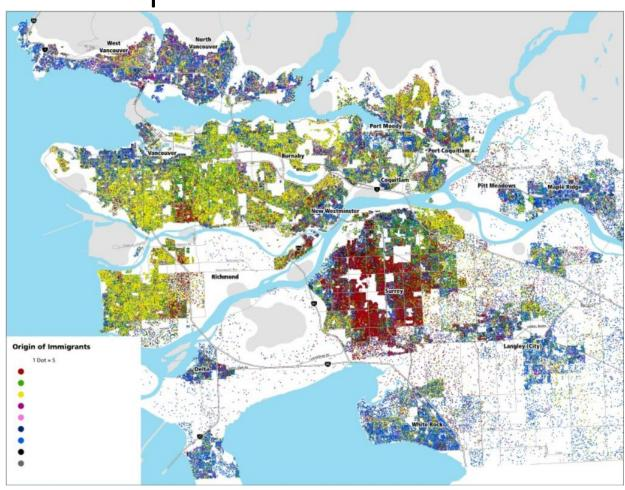
Q.21.:This is a ethnic/race map of Vancouver city in Canada. People immigrated from the same area tend to cluster together in districts. Which colour resembles immigrants from Europe?

A) red

B) yellow

C) blue

D) green



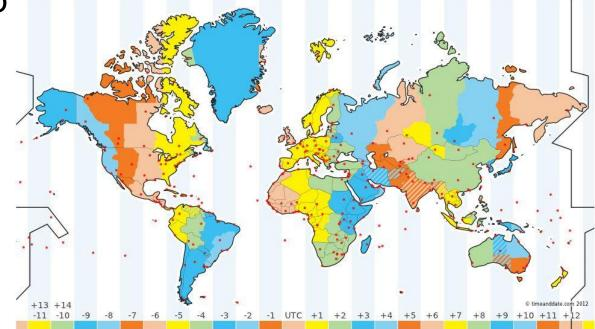
Q.22.: UN officers from New York, Brussels and Singapore want to hold a video conference on 7th April. The officers are available for such emergency calls from 7 am till 9 pm. They adjust the exact start time to the officer from NYC. According to NYC time when should they start the call to be okay for everyone?

A) 8 am

B) 10 am

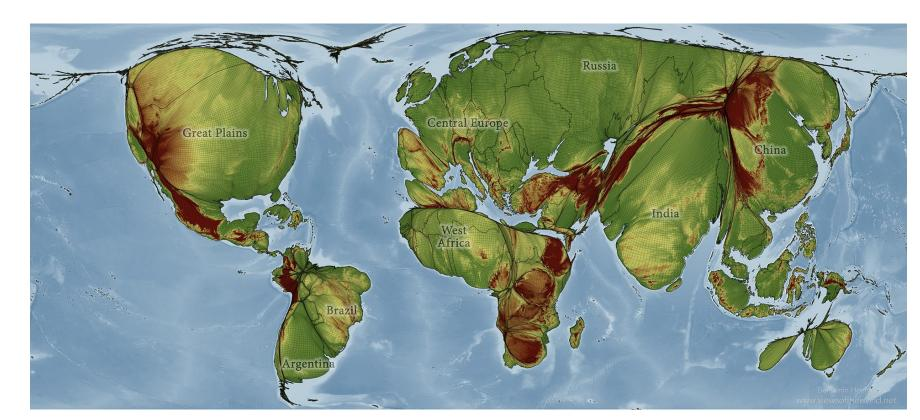
C) 3 pm

D) 4 pm



Q.23.: This map was transformed due to the abundance of a vital element of life in the area. Which is this element?

- A) natural gas
- B) croplands
- C) drinking waterD) sunlight



Q.24.: This natural beauty appears in our atmosphere. But in which sphere exactly?

A) stratosphereB) troposphereC) thermosphereD) mesosphere



Q.25.: In which country iGeo has NOT been held until 2018?

A) Portugal

- B) Poland
- C) Romania

D) Taiwan



You have reached the last slide of the Multimedia Test

Click on the arrow \leftarrow or \uparrow to go back to the previous page(s) if you wish to check your answers

OR

Wait silently until the time is up.

